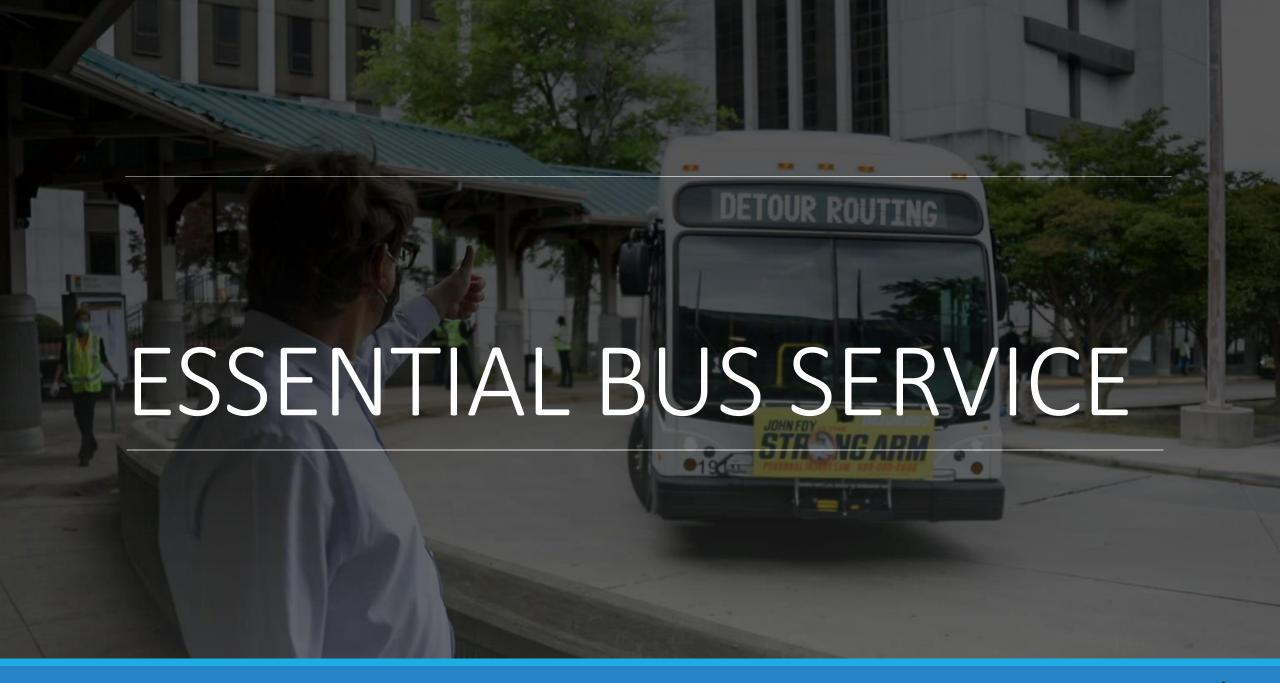


JEFFREY A. PARKER | GENERAL MANAGER/CEO
COLLIE GREENWOOD | DEPUTY GENERAL MANAGER, OPERATIONS


AGENDA

- ✓ Essential Bus Service Update
- ✓ MARTA 2040 Expansion Program
- √ Federal Outlook
- ✓ Clayton Partnerships
- ✓ Bus Network Redesign



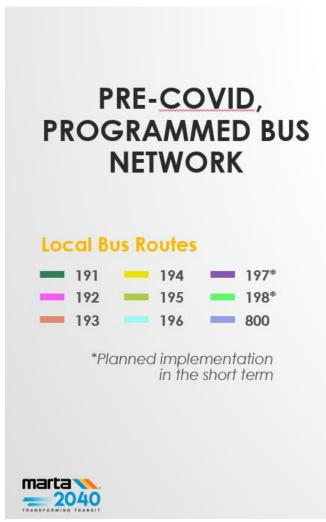
ESSENTIAL BUS SERVICE UPDATE

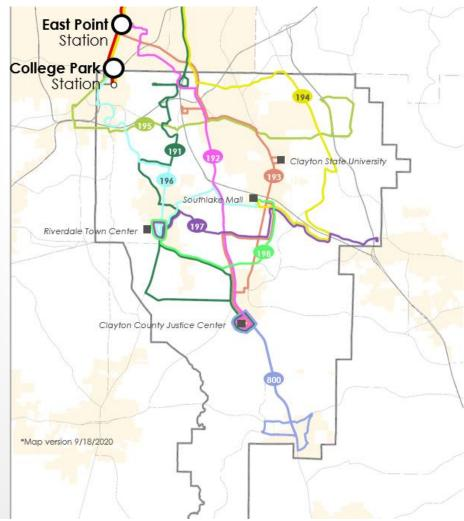
- ✓ Plan to Restore to all 110 Routes April 24
 - ✓ Antimicrobial Air Filtration
 - ✓ Needlepoint Bi-Polar Ionization
 - ✓ Protective Shields for Operators
 - ✓ Regular Cleaning with Electrostatic Sprayers
 - ✓ Masks
 - ✓ Federal Requirement
 - ✓ Mask Compliance 99%
 - ✓ Available on all buses



CLAYTON ROUTES 197 AND 198

- ✓ Routes 197/198 will be in the August "Mark Up"
- ✓ Set for Implementation Fall 2021
- ✓ MARTA will meet commitment in 15th Amendment to have routes in service in 2021

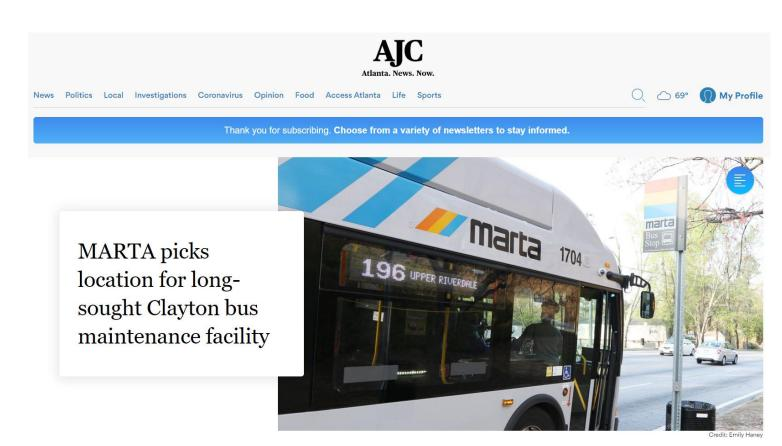






O&M FACILITY UPDATE

- ✓ February 9 FTA Approved
- ✓ March 11 MARTA Board of Directors Approved Resolution
- ✓ March 15 City of Forest Park Approved Resolution



O&M FACILITY UPDATE







O&M FACILITY UPDATE

- ✓ Positive future net fiscal impact of about \$174K annually on the City of Forest Park
- ✓ MARTA will employ roughly 4x more workers on site than its current use
- ✓ With a multiplier effect of this investment 733 new permanent jobs could be created in Forest Park
- ✓ Creation of 368 in-county jobs over the construction period
- ✓ A \$110+ million impact on total Clayton County economic output

The facility will support operations of:







The facility will also include:





CLAYTON TRANSIT SYSTEM PLAN



30-year transit vision for Clayton County



Creates a list of prioritized transportation projects providing enhanced mobility



Offers a redesigned and improved transit network



Introduces new transit elements: Mobility Hubs, Arterial Rapid Transit (ART), Bus Rapid Transit (BRT), and additional Park & Ride lots



CLAYTON SYSTEM PLAN ENGAGMENT SUMMARY

- ✓ Clayton County Road Show Sept. 2020
- ✓ Public Comment Period Nov. 2020 through Dec. 2020
 - **✓** Project Website
 - ✓ Over 1,200 page views
 - Outbound text message campaign
 - ✓ Over 52,000 text messages sent
 - **✓** Feedback Received
 - ✓ 59 comments received
 - **✓** Positive community support
- ✓ Next Steps
 - ✓ Spring 2021 Finalize implementation strategy
 - ✓ Summer 2021 MARTA Board adoption
 - ✓ Winter 2022 Initiate implementation of Phase 1 recommendations as scheduled



COMPLETE PLAN: PHASES 1 & 2

BRT Route

701 – College Park to Southlake via Riverdale

ART Routes

- **202** US 41 East Point to Clayton Justice Center
- **203** Riverdale to Justice Center

Proposed High-Capacity

Corridor SR 54 Corridor (Under Analysis)

Local Bus Routes

— 191 **—** 194 **—** 197

— 192 **—** 195 **—** 198

— 193 **—** 196 **—** 199

Transit Facilities

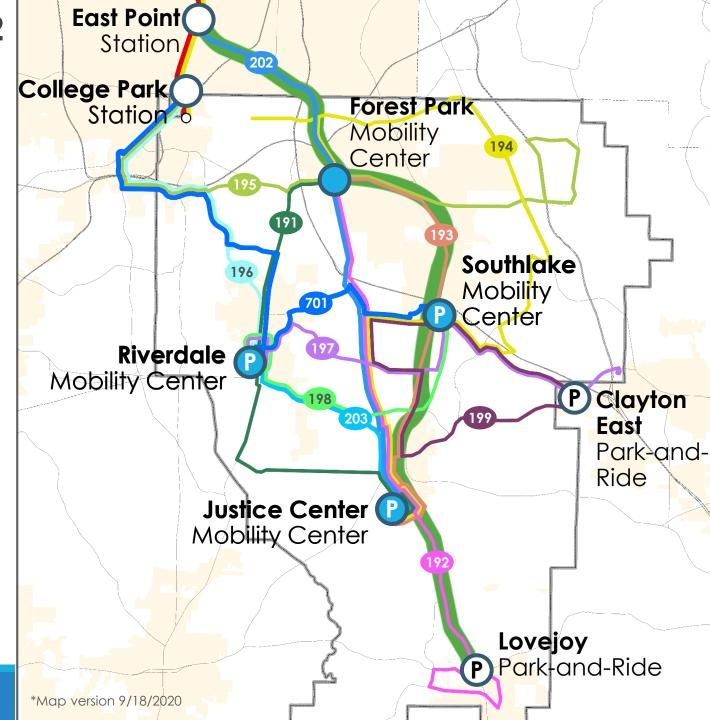
Park-n-Rides: Mobility Hubs:

P Lovejoy Forest Park P Justice Center

P Clayton East

Southlake

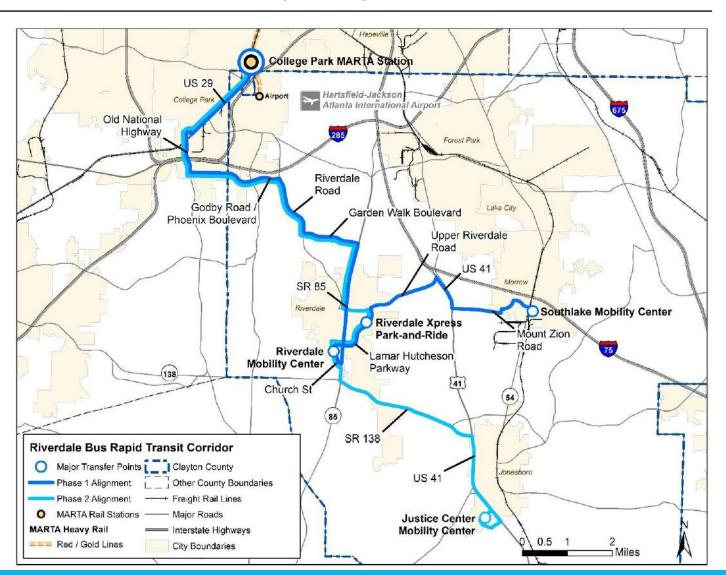
Riverdale



RIVERDALE BUS RAPID TRANSIT UPDATE

✓ Alignment selected for BRT

- ✓ Phase 1: College Park to Southlake
 - ✓ 17 miles with 15 stations
 - √ 7,200 forecasted daily riders
- ✓ Phase 2: College Park to Jonesboro Justice Center
 - √ 7 miles with 4 stations
 - √ 3,600 forecasted daily riders



RIVERDALE BUS RAPID TRANSIT

- ✓ Public and Stakeholder engagement is scheduled for April 15 May 15, 2021
- ✓ Anticipated to enter environmental phase in Summer 2021



Your feedback on the recommendations is important to us.

JOIN THE CONVERSATION!

RIVERDALE BUS RAPID TRANSIT

Virtual Public Meeting & Public Comment Period

April 15 - May 15, 2021

There will be two virtual meetings to learn more about Riverdale BRT and ways to provide comments.

MARTA introduces new High-Capacity transit options in Clayton County. Learn about the future of Riderdale Bus Rapid Transit including:

Service and station features • Proposed alignments • Timeline

Thursday, April X 6:30p.m. or Saturday, April X 11:00a.m.

THREE WAYS TO JOIN:

- 1 View the meeting live at itsmarta.com
- Preregister at connectclayton.com
- 3 Dial in number XXX-XXXX Code: XXX-XXXX

For those without web access, visit Clayton County Library branches to access the website, join the virtual Public Meeting and leave feedback at clayton@itsmarta.com.





FEDERAL OUTLOOK

Biden Administration Priorities

- ✓ Emphasis on resilience
- ✓ Infrastructure investments as means to economic recovery

Key Policies

- ✓ Additional COVID relief
- ▼ FAST Act Reauthorization
- ✓ Community Project Funding by Members





Secretary Pete Buttigieg





Administrator Nuria Fernandez



CONGRESSMAN DAVID SCOTT VACCINATION EVENT

- ✓ MARTA Mobility van to support the second shot vaccine event at Mundy's Mill High School on March 6
- ✓ Partners included Fire & Emergency Services, Police, Sheriff, Senior Services, Delta Sigma Theta sorority, and Congressman Scott's Office
- √ 80 participants utilized the L-van



BUS KING

- ✓ MARTA was pleased to provide Clayton County advertising space on buses to display the new Clayton County logo
- ✓ In-kind value of \$1800



DELTA MASS VACCINATION SITE SHUTTLE

✓ MARTA is providing free shuttles from College Park Station to Delta Air Museum

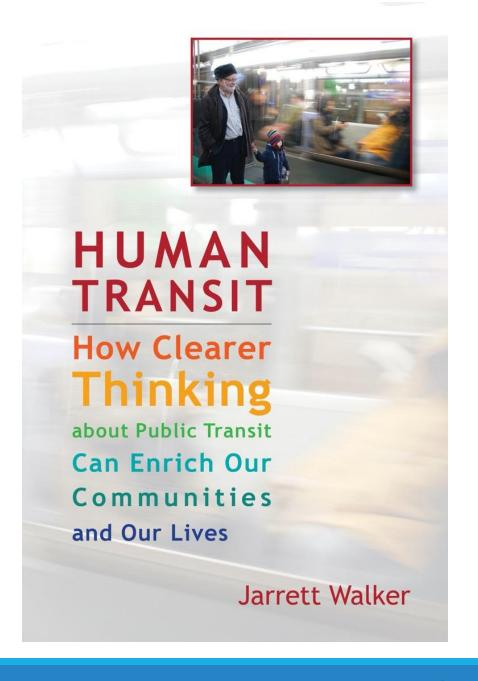




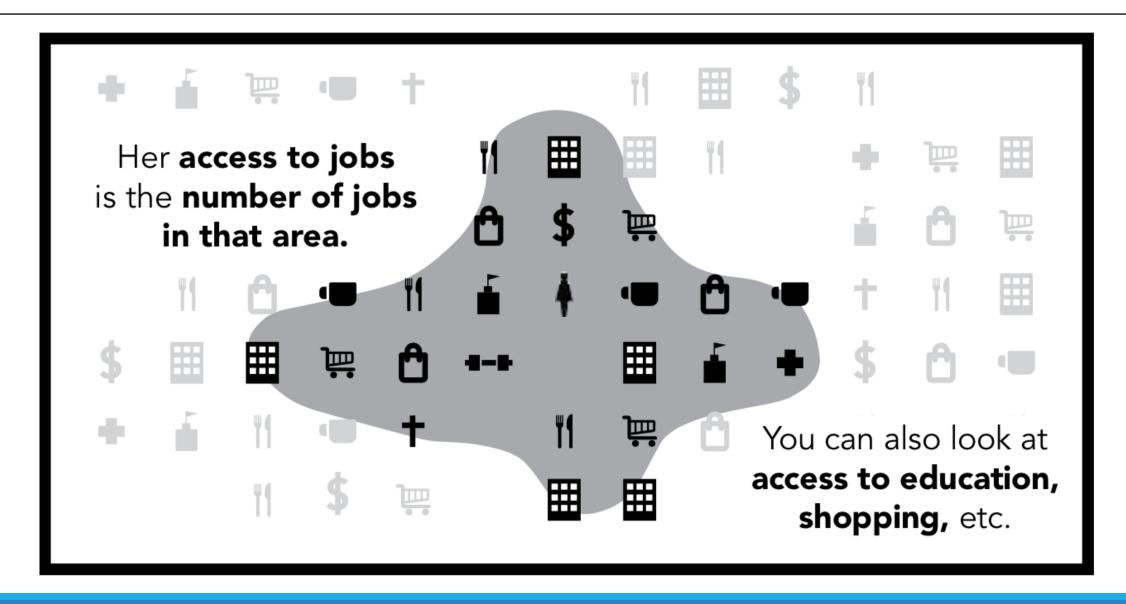
JARRETT WALKER + ASSOCIATES

Let's think about transit

We foster clear conversations about transit, leading to confident decisions.



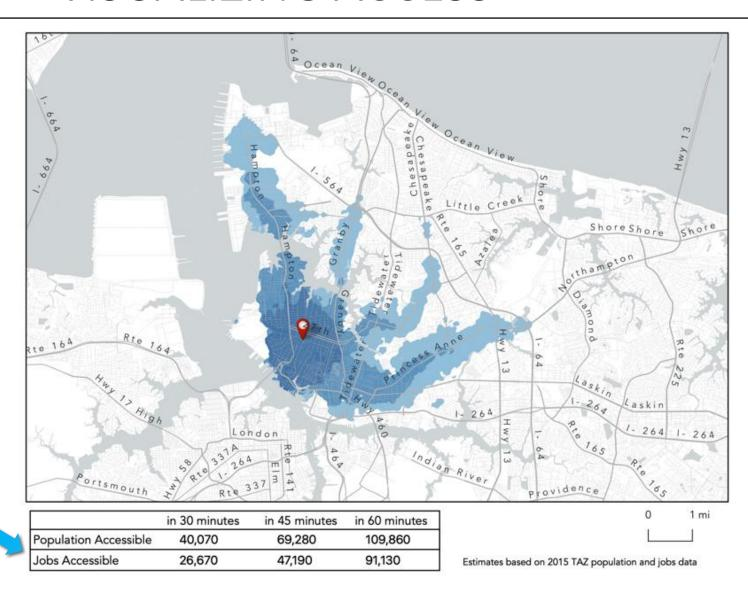
WHAT IS ACCESS?



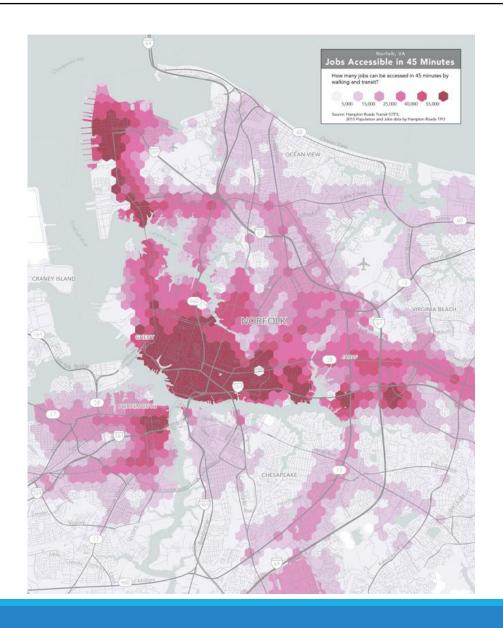
VISUALIZING ACCESS

Access from a particular spot in Norfolk, VA

The number of jobs reachable is a measure of access.



ACCESS ACROSS AN AREA



Each point is colored by the number of jobs reachable from there.

Now we can say: The average Norfolk resident can reach 30,000 jobs in 45 minutes.

Can we grow that number? Should we?

ACCESS IS HOW NETWORK DESIGN AFFECTS RIDERSHIP

✓ When a transit network maximizes access, it increases the likelihood that the service is useful for any particular trip.

- ✓ Maximizing access by transit also improves:
 - ✓ Access to economic opportunity.
 - ✓ Personal freedom.
 - √ Value of investments in a walkable community.
 - ✓ Functionality of the city.

HOW TRANSIT EXPANDS ACCESS

The most efficient access-expanding service is

- Frequent
- Reasonably fast and reliable.
- Available when you need it (span of service)


...and focused where there are many people and activities that can benefit.

DENSITY

DENSITY How many people, jobs, and activities are near each potential transit stop?



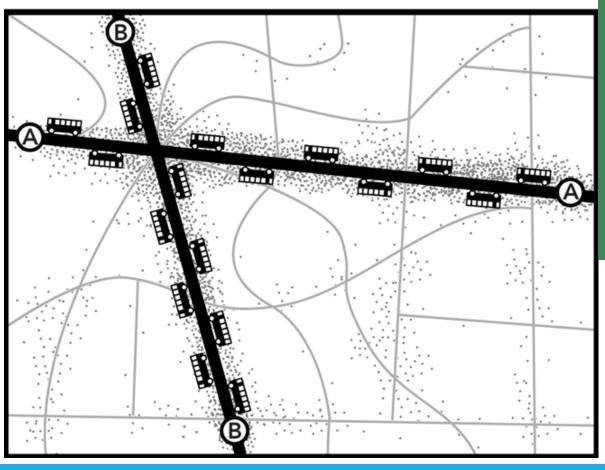
DIFFERENT GOALS, DIFFERENT SERVICE



Imagine you had 18 buses to serve this fictional town.

Dots are the locations of residents and jobs

RIDERSHIP GOAL



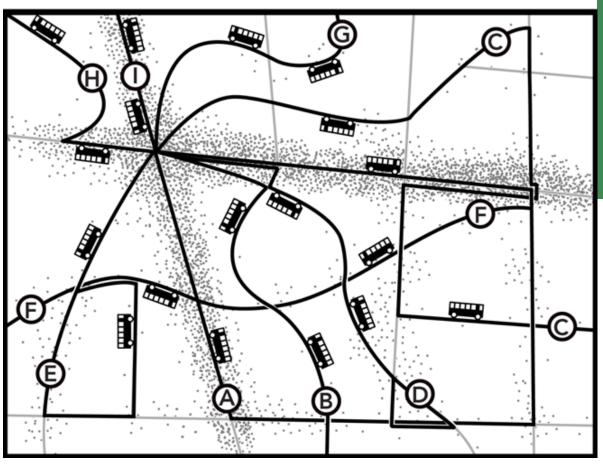
The Ridership Goal

Maximum access for the greatest possible number of people

But:

- not available for everyone
- not necessarily available to all the people who need it most.

COVERAGE GOAL

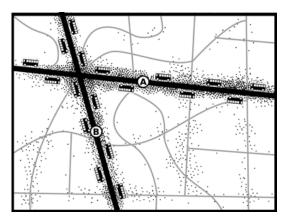


The Coverage Goal

Some service near everyone, a baseline level of access everywhere.

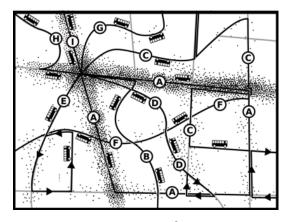
But it's unlikely to be useful for many people and trips.

WHY BOTH GOALS MATTER



Ridership Goal

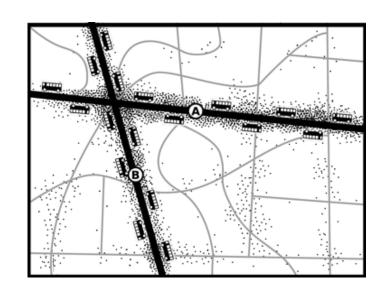
- Maximum <u>average</u> access to opportunity.
- Lowest subsidy per passenger.
- Support dense and walkable development.
- Emissions reduction.
- Reduction in vehicle miles traveled.

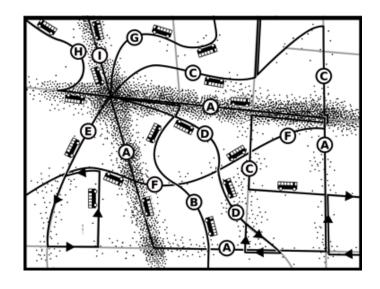


Coverage Goal

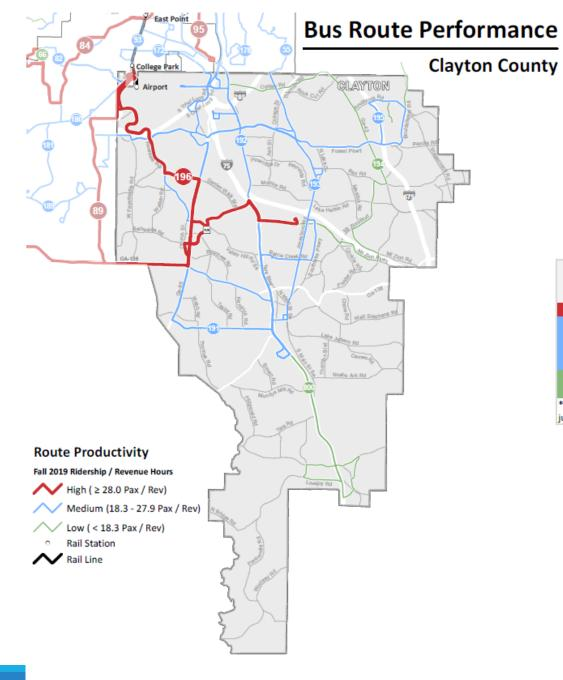
- Some service near <u>every</u> home and job.
- Baseline level of access available everywhere.
- Service to every member city or electoral district.

THE TRADEOFFS ARE UNAVOIDABLE





But you CAN choose a deliberate balance point on the spectrum. ("Devote _____% of our resources to the ridership goal and _____% to the coverage goal.")



Bus Routes within Clayton County			
	Route	Name	Weekly Passengers per Revenue Hour
High	196	Upper Riverdale / Southlake	31.0
Medium	192	Old Dixie / Tara Boulevard	26.2
	195	Forest Parkway	21.7
	193	Morrow / Jonesboro	20.1
	191	Riverdale / ATL Intl Terminal	19.2
Low	194	Conley Road / Mt Zion	14.9
	800	Lovejoy	10.3
*Bus Route considered within jurisdiction if ≥40% of revenue miles occur within			

*Bus Route considered within jurisdiction if ≥40% of revenue miles occur within jurisdictional boundary

TIMELINE

